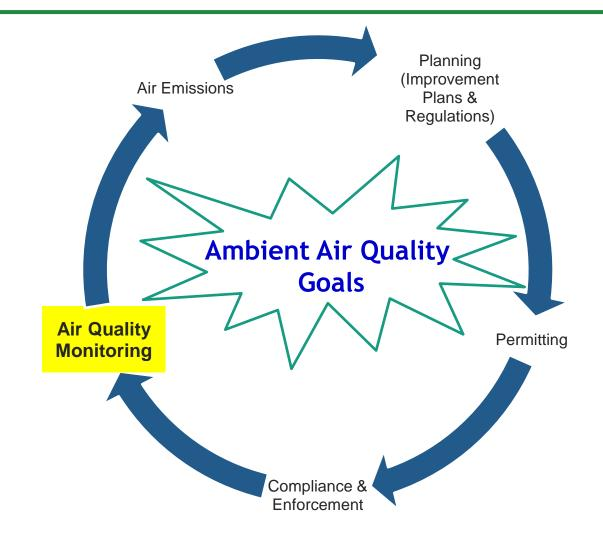
Clearing the Air: Community Meeting and Discussion on Ward 8 Air Quality Monitoring

Community Meeting: June 2023



How Does the Air Quality Program Work?





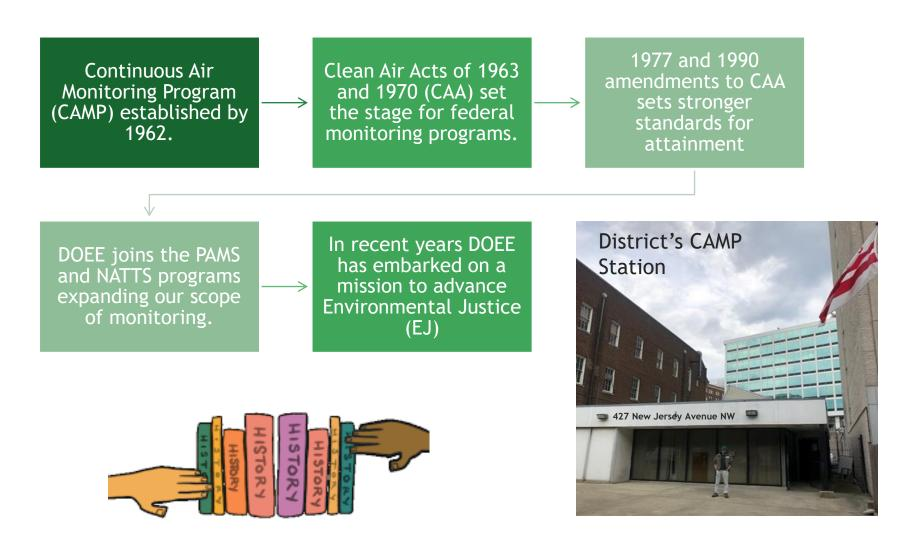
Why Monitor Ambient Air Quality?

- Protecting public health
 - air quality levels vs. national standards
- Identifying air pollution sources
- Developing air pollution controls
- Science and research
- Public outreach and education



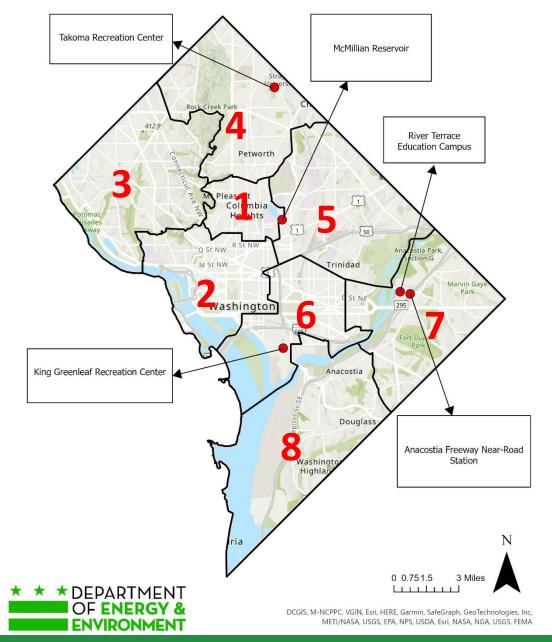


The History of D.C.'s Air Monitoring Program



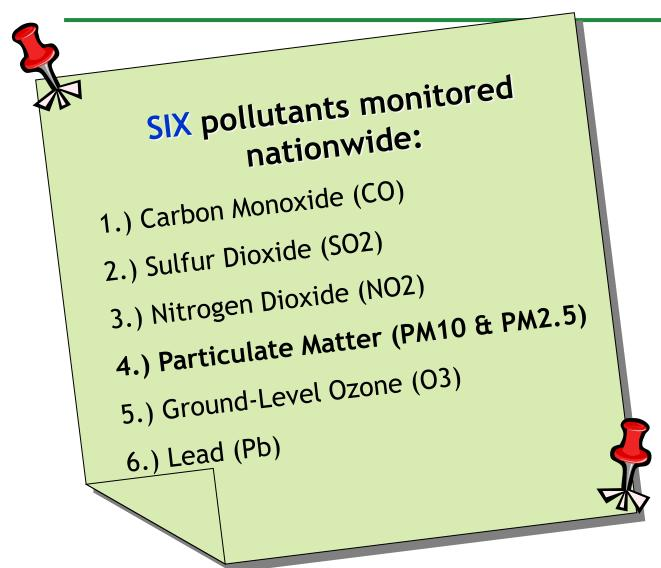


Washington DC's Ambient Air Monitoring Network





What is the Focus: Particulate Matter



EPA established National Ambient Air Quality Standards for these SIX "criteria" air pollutants



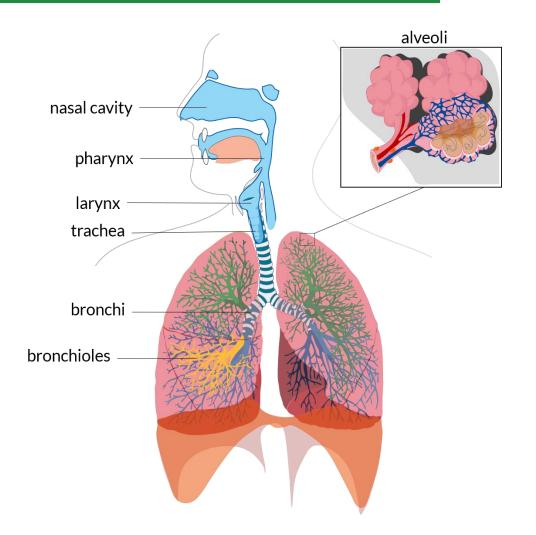
National Ambient Air Quality Standards (NAAQS)

Pollutant	NAAQS	Status
PM2.5 PM10	35 µg/m ³ & 12 µg/m ³ 150 µg/m ³	
Ozone	70 ppb	
Carbon Monoxide	35 ppm & 9 ppm	
Nitrogen Dioxide	100 ppb & 53 ppb	602
Sulfur Dioxide	75 ppb	()
Lead	0.15 µg/m ³	0
Source: https://www.epa.gov/criteria-air-pollutants/naaqs-table		



Public Contact With Air Pollutants

- Most air pollutants enter our bodies through the respiratory system.
- They come in the form of gaseous or particle pollutants.
- They are either exhaled, left in the lungs, or absorbed into the blood Stream.
- Children and older adults are the most vulnerable populations.



@DOEE_DC

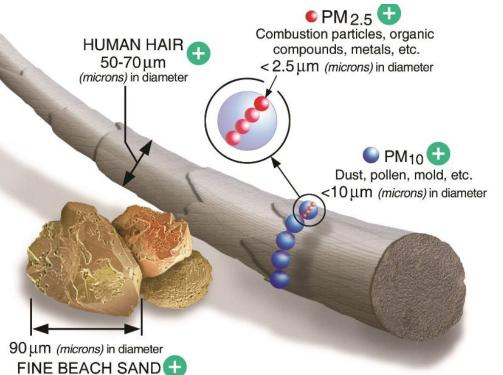
The Health Effects of Particulate Matter

Heart:

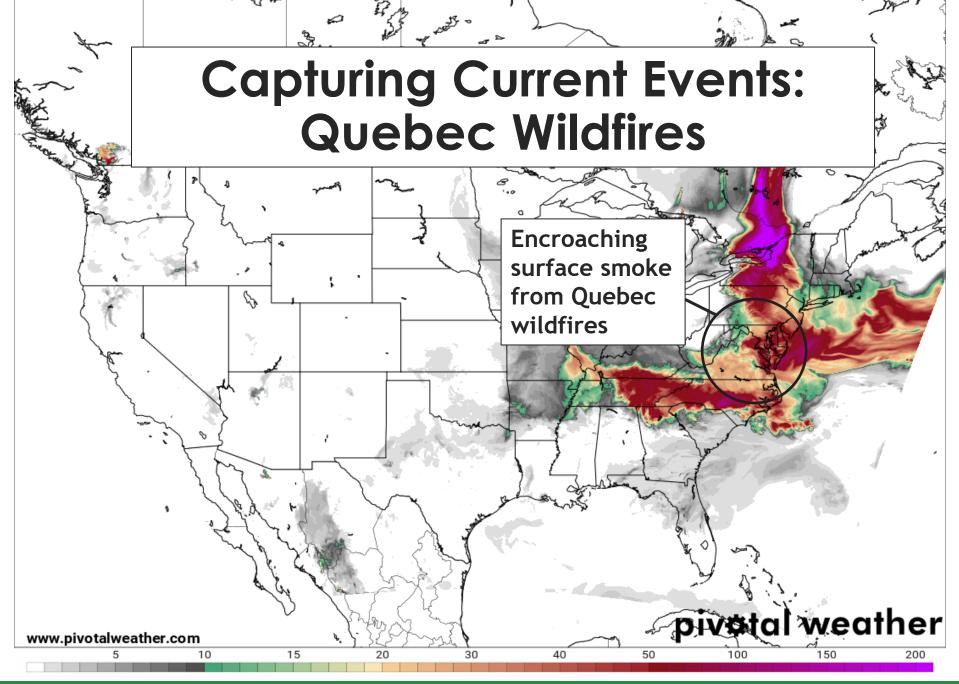
- Irregular heartbeat
- Nonfatal heart attacks
- Premature death in those with heart disease

Lungs:

- Aggravated asthma
- Decreased lung function
- Premature death in those with lung disease

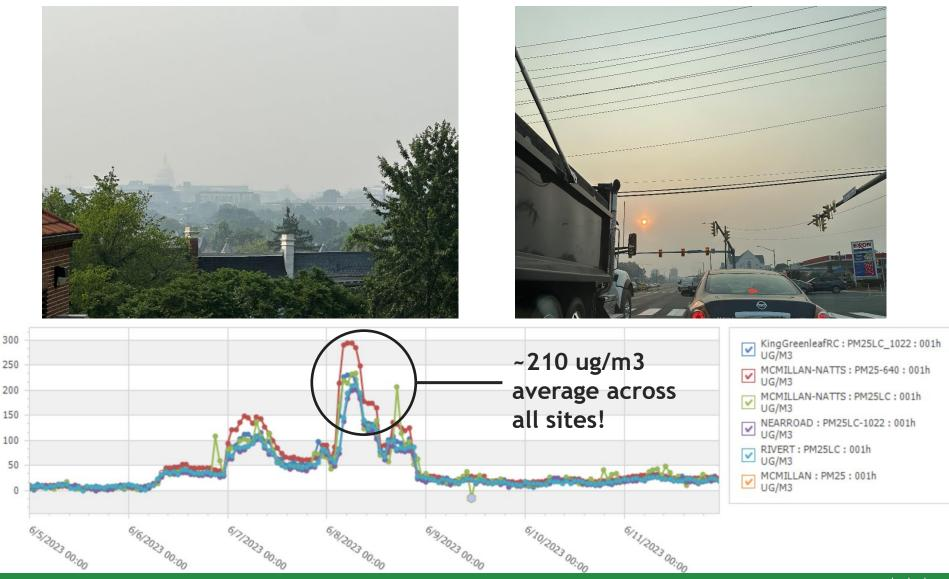






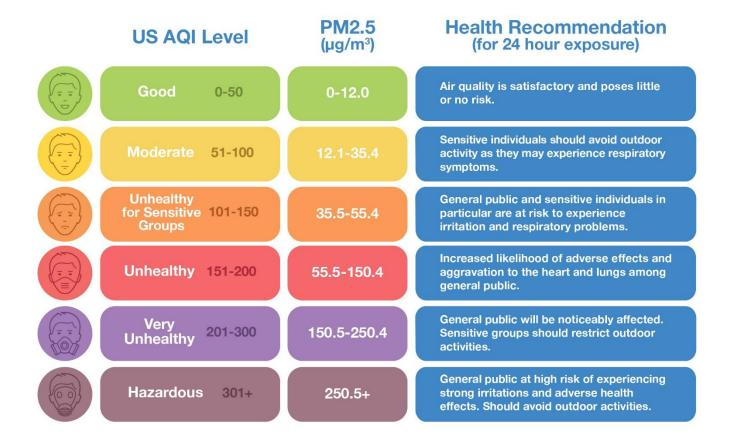


Capturing Current Events: 6/8/23




@DOEE_DC

PM2.5 and the Air Quality Index (AQI)





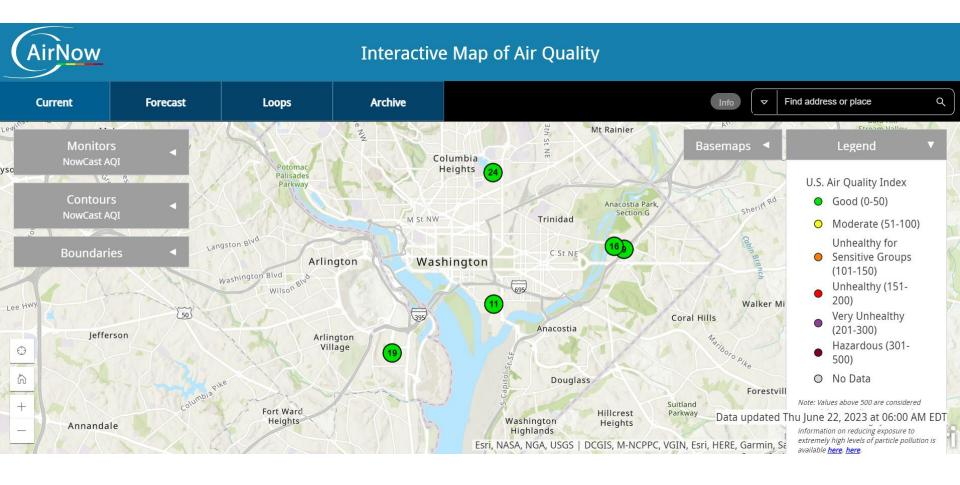
Where to find Air Quality Data?



Real-Time Data	Quality-Assured Data
https://www.airnow.gov/	<u>https://www.epa.gov/</u> outdoor-air-quality-
http://www.cleanairpartn	data
<u>ers.net/current-and-</u> <u>forecasted-air-quality</u>	



AirNow: Air Quality Map

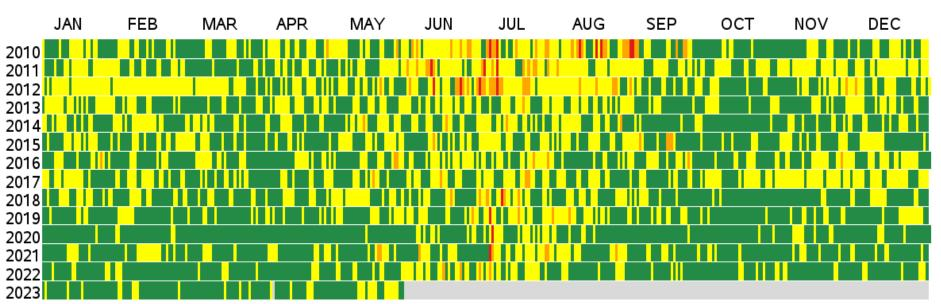


@DOEE_DC

EPA Repository: Historical, Quality Assured Data

Daily AQI Values, 2010 to 2023

District of Columbia County, DC



AQI Category

- Good (<= 50 AQI)
- Moderate (51-100 AQI)
- Unhealthy for Sensitive Groups (101-150 AQI)
- Unhealthy (151-200 AQI)
- Very Unhealthy (201-300 AQI)
- Hazardous (>=301 AQI)



Introducing the Ward 8 ARPA Grant





New Air Monitoring Station in Ward 8: What does the Grant Provide?

 The primary objective of this project is to enhance monitoring of PM2.5 and other National Ambient Air Quality Standard (NAAQS) pollutants in and near communities with environmental justice concerns, who face disproportionate exposure to these pollutants and health risks which are also associated with increased vulnerability to COVID-19.






New Air Monitoring Station in Ward 8: EPA Siting Requirements

The monitor must be:

- Between 2m and 15m above ground level
- Have at least 1m of space on all sides
- Avoid minor sources
- Have unrestricted airflow
- >10m distance from the drip line of trees
- 100m-250m minimum distance from major roadways

New Air Monitoring Station in Ward 8: What is Environmental Justice (EJ)?

The EPA and DOEE define EJ as the **fair treatment** and meaningful involvement of all people with respect to the development, implementation and enforcement of environmental laws, regulations and policies.



@DOEE_DC

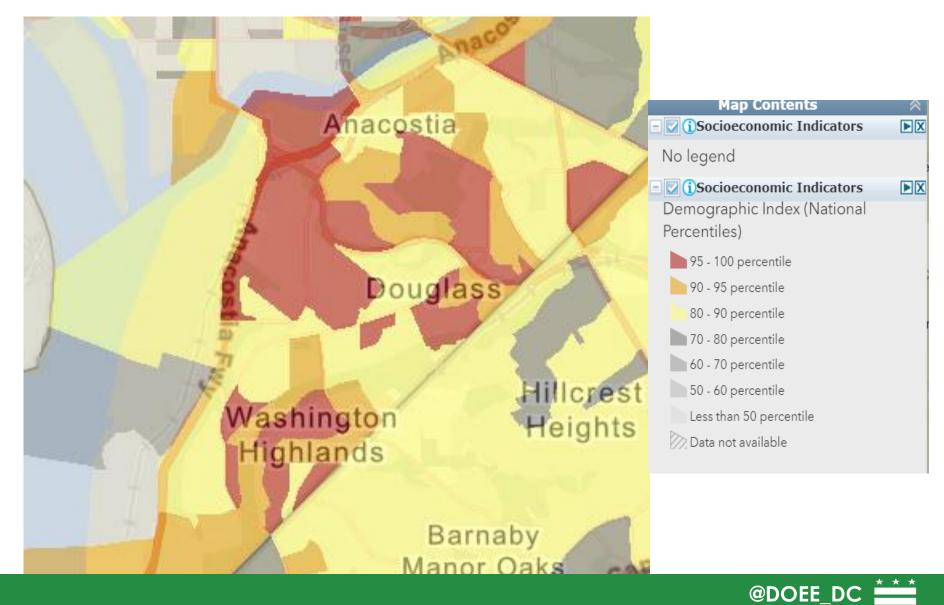
New Air Monitoring Station in Ward 8: EJ Considerations in the District

Some indicators we look for includes:

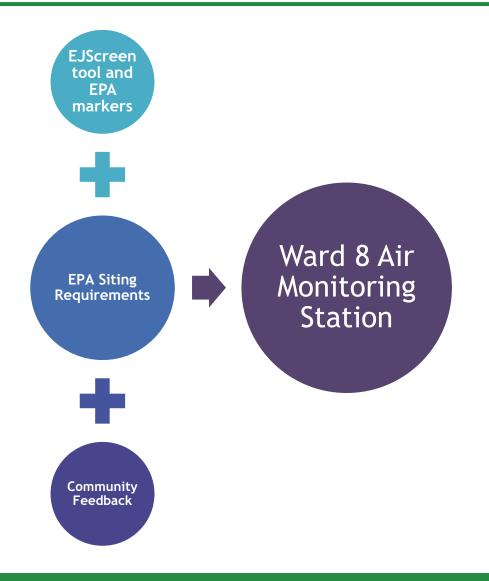
- If an area is above the 80th percentile or higher in the EPAs demographic index
- Is an area historically affected by redlining or FHA grading systems
- A disparity in health problems or life expectancy with other areas
- A lack of monitoring stations for pollutants key to calculating local AQIs



New Air Monitoring Station in Ward 8: EPA EJScreen Tool

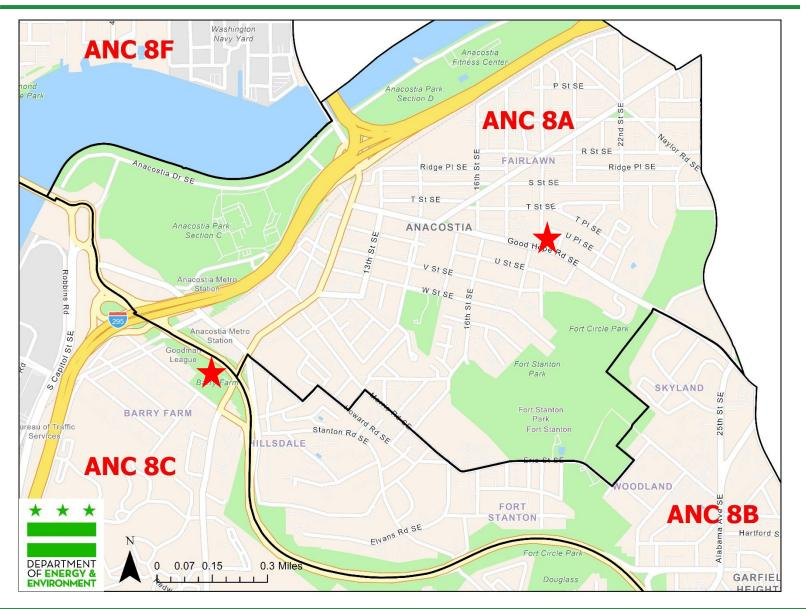


New Air Monitoring Station in Ward 8: What Makes a Good Site?





Potential Sites for the Ward 8 Monitor





New Air Monitoring Station in Ward 8: Our Favorite Sites

Barry Farm Recreation Center

Anacostia Neighborhood Library







Barry Farm Recreation Center

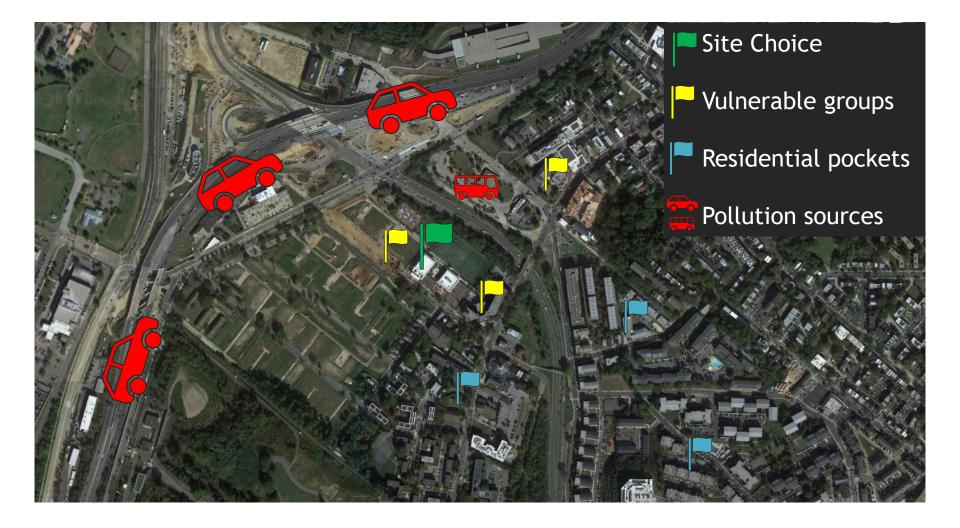


Image courtesy of Google Earth



Anacostia Neighborhood Library





Barry Farm Recreation Center

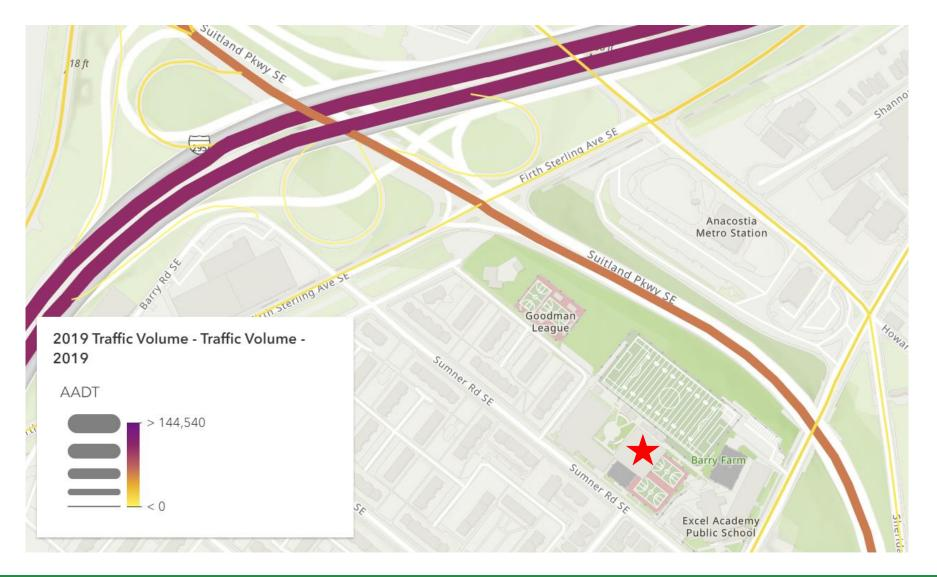


Image created with arcgis mapviewer



Anacostia Neighborhood Library

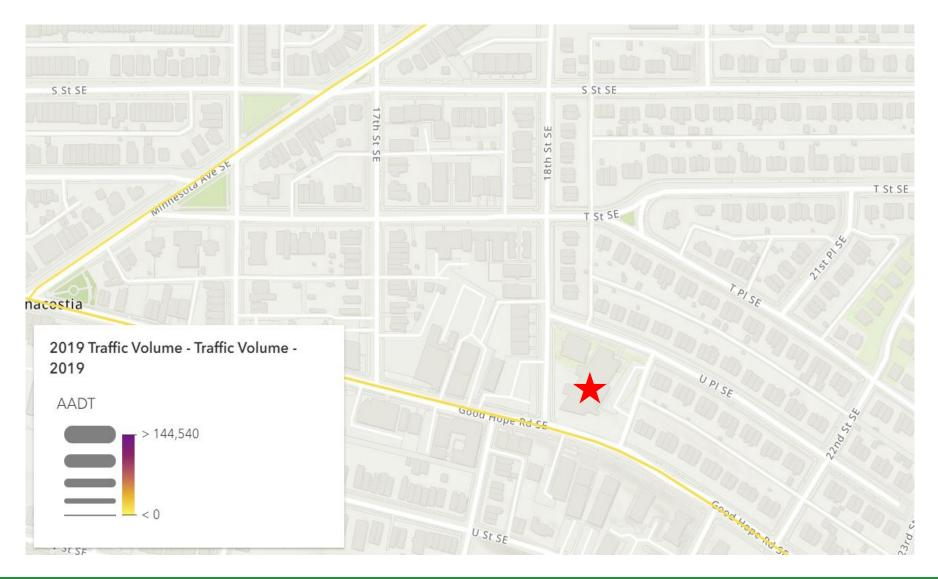


Image created with arcgis mapviewer



DOEE's Recommendation for Ward 8

The Barry Farm Recreation Center, due to its proximity to a major source of PM in the area and vulnerable groups such as children and the elderly, is a prime example of a PM monitoring site.





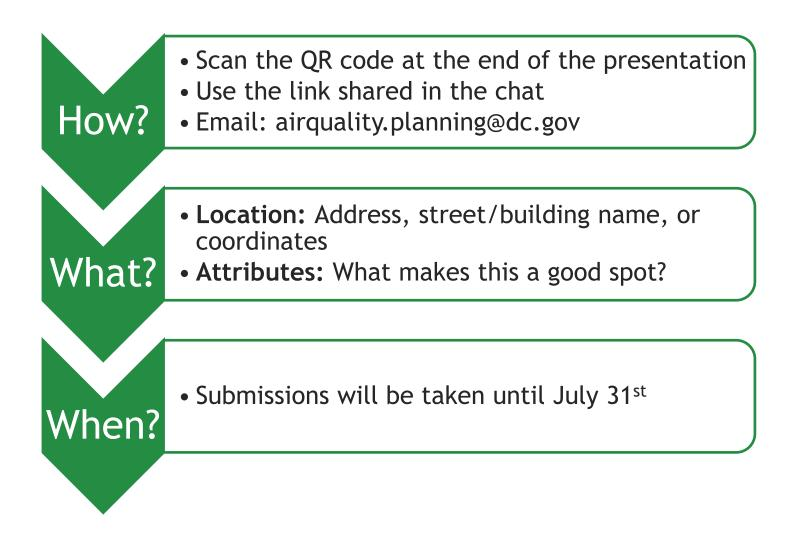
Your recommendation for Ward 8

- You know your community better than we do!
- Are there any locations you'd like us to examine?
- Even if you don't have suggestions, tell us which example you preferred?
 - Barry Farm Recreation Center
 - Anacostia Neighborhood Library





Your recommendation for Ward 8





We Would Love To Hear From You!

SCAN THE QR CODE*

*All Responses are Confidential





Other DOEE Air Quality Monitoring Projects

- Hyperlocal monitoring pilot with Aclima (6/15 6/28/23)
 - > Pilot program is in Ivy City/Brentwood, Buzzard Point, and Mayfair
 - > Planning to expand to other parts of the District in 2024
 - Will use data to identify sites for additional stationary sensors
- EPA Grant Enhancing air quality data with community storytelling to advance environmental justice
 - DOEE received the grant award from the EPA in June and will soon convene our partners



Stay connected with our resources

Contact:

Randall Bowers (202) 309-7007 randall.bowers@dc.gov

Dr. Rama Tangirala (202) 535-2989 rama.tangirala@dc.gov Jackey Lam (202) 309-5998 jackey.lam@dc.gov

Hannah Ashenafi (202) 281-7485 hannah.ashenafi@dc.gov <u>Special thanks to:</u> Amanda Lahan Joseph Jakuta



If you would like to know more, please follow us!



Clearing the Air Community Workshops

